

## The Research Bureau

**Union Hill Spring 2007 ComNET Review** 

Independent Research in the Public Interest www.wrrb.org

#### What is ComNET?

## Computerized Neighborhood Environment Tracking

A systematic process to record the physical conditions in your neighborhood that may require attention.



### What's changed since ComNET began?

- Citywide, more than 12,700 problem conditions documented since 2001
  - 57 surveys in 13 neighborhoods
- Seven out of 10 (69%) of previously documented problems have been resolved
- City and community use data to identify and quantify problems
- Developed proactive approaches to dealing with problems- something getsdone

## What Types of Conditions are Tracked?

Abandoned buildings

Abandoned vehicles

Buildings- window boarded/broken

Clogged sewers

Crosswalks-fading lines

Curbs-broken

Curbs- not level with street

**Dumpster- overflowing** 

Graffiti

Institutions

Lampposts- bulb out

Litter/Dumping

Sidewalk-

encroachment

Street- dirt/sand

Street Sign- missing

Street- under

construction/repairs

Street- patching uneven

**Traffic Lights- operating** 

Trees- Dead

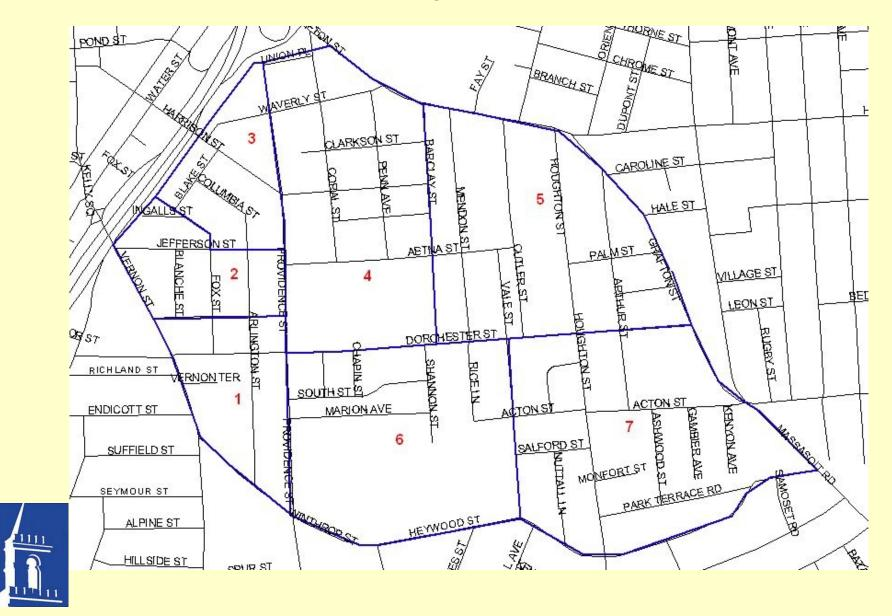
**Utility Covers missing** 

Vegetation/weeds-

overgrown



## **Survey Area**



#### **ComNET Results: Union Hill**

- ❖Initial survey conducted in 2002
- ❖ Follow-up surveys conducted in 2003, 2004, 2005 & 2007
- Surveys track status of previously identified problems as well as noting new problems



## **Union Hill Results (Cont.)**

- 1,881 problem conditions have been identified since 2002
- ❖ Almost half (48%) of all problems were street and sidewalk issues
- Problems are grouped according to whose responsibility it is to address the issue
  - ■53% of the problems identified are the responsibility of the Department of Public Works & Parks
  - ■25% of problems are "community issues"
- 68% of previously identified problemshave been resolved

#### The Good News: 942 Problems Resolved

#### **❖**Examples include:

- 153 sites with litter
- 92 sidewalk trip hazards
- 78 locations where dumping occurred
- 28 potholes
- •23 locations with graffiti
- 41 abandoned/unregistered vehicles
- 82 locations where weeds/vegetation overgrown



### 221 Problems Resolved Recently

#### **❖**Examples include:

- 4 abandoned/ unregistered vehicles
- 29 locations with overgrown weeds/ vegetation
- 20 sidewalk trip hazards
- 6 locations with potholes/ uneven road
- •52 sites with litter
- 9 sites with dumping



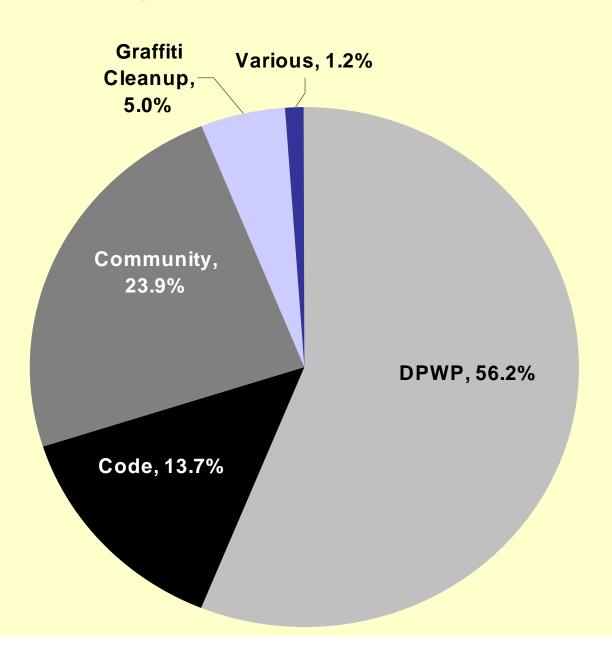
## The Bad News: 939 Problems Remain

#### **❖**Examples include:

- 188 sidewalk trip hazards
- 227 locations with litter
- 37 dumping sites
- 22 locations with potholes/uneven road
- 40 sites with overgrown weeds/vegetation
- 41 sites with graffiti

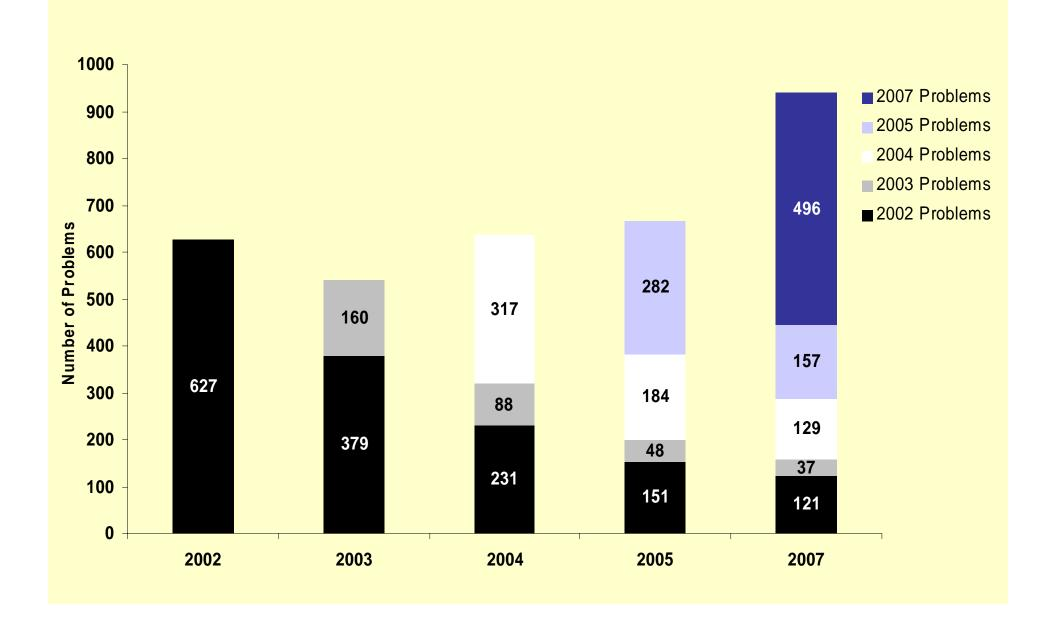


### 939 Remaining Problems: Who Is Responsible?





## **Tracking Problems Over Time**



## **What Happens Next?**

- ❖ All of the problems recorded that are the responsibility of a City agency will be shared with the appropriate agency, including specific details about each problem and its location.
- The City then determines how the problems will be addressed. Some of these problems will be addressed more quickly than others.

# Addressing neighborhood problems: Where do we begin?

- Prioritize problems and be realistic you won't solve everything at once!
  - •What's most important to residents?
  - •What resources are necessary to resolve problems?
  - •Who else do you need to engage? How?
  - Map out a plan assigning roles, responsibilities, timeline, etc. and keep track of progress.

